

### **DISTRICT HEALTH PROFILE SKARDU**

### Introduction

District Skardu	Number of Health Facilities by Type				
	DHQH	СН	RHCs	BHUs	Total
# of facilities listed by HID	1	4	1	4	24
# of facilities surveyed	1	4	1	1	7

Source: pspu.punjab.gov.pk/system/files/HFA-Skardu.pdf

### **Demographic Profile**

Indicators	Value	Indicators	Value
Area	22,000 Sq. Km	Population of Tehsil Gultari	36,210
Total Population (Est 2014)	318, 943 persons	Population of TMC	28,023
Population of Tehsil Rondu	16,812	Urban Population	13%
Population of Tehsil Skardu	172,083	Rural Population	87%
Population of Tehsil Shigar	59,395	Sex ratio (number of males over 100 females) at birth	87
Population of Tehsil kharmang	34,443		

Source: 1998 Census Report

### **Population Group**

Population groups	Standard demographic (%)	Estimated population	Population groups	Standard demographic (%)	Estimated population
Under 1 year	2.70	5,801	Women 15-49 years	22.00	47,267
Under 5 year	13.40	28,790	Married Women of Child Bearing Age (CBAs)	16.00	34,376
Under 15 year	41.97	90,172	Pregnant women	3.40	7,305
			Expected births	2.90	6,230

Source: pspu.punjab.gov.pk/system/files/HFA-Skardu.pdf

### **Health Facilities (Public Sector)**

Туре	Number	Bed strength
DHQ Hospital	1	145
THQ Hospital	4	90
RHCs	1	20
BHUs	4	-
Govt. Rural Dispensaries	58	-
MCH Centres	22	-
Sub Health Centres	22	-

Source: pspu.punjab.gov.pk/system/files/HFA-Skardu.pdf

### **Health Budget**

District Health Budget	2007-08		2008-	2008-09		2009-10	
	Allocation	Expenditure	Alllocation	Expenditure	Allocation	Expenditure	
Non- Development	53.841	53.41	79.002	79.0	56.108	56.0	
Development	-	-	-	-	-	-	
Total	53.841	53.41	79.002	79.0	56.108	56.0	

Source: pspu.punjab.gov.pk/system/files/HFA-Skardu.pdf

## Health Infographic - District Skardu

**Demographics** 

Area **22,000** 

Projected Population 2013

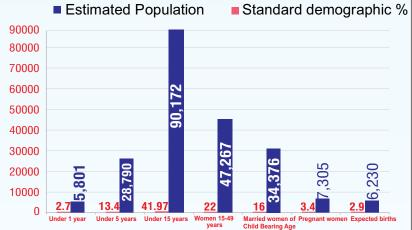
318,943

Population Density

13



# Standard Demographic % of different Population Groups\*



<sup>\*</sup>Population for these groups calculated for estimated population of 2013 (CBAs) Source: Health facility Assessment by TRF Pakistan: 2012 pspu.punjab.gov.pk/system/files/HFA-Skardu.pdf

## Health Indicators\*

Population of Tehsil Gultari

Population of Tehsil Rondu

Population of Tehsil Shigar

Population of Tehsil Skardu

**Urban Population** 

**Rural Population** 

Population of Tehsil Kharmang

Total Health Facilities

Total No. of Beds

Infant Mortality Rate
Under 5 Mortality Rate

Maternal Mortality Rate

Maternal Mortality Rate

255

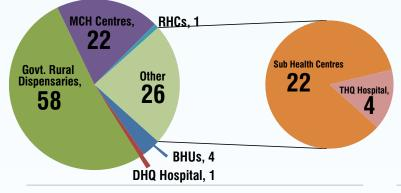
62/1000 Live Births

Maternal Mortality Rate

201/100.000 Live Births

\*Source: pspu.punjab.gov.pk/system/files/HFA-Skardu.pdf

## **Number of Health Facilities**



### **Number of Doctors/ Nurses**

Number of Doctors

216



36,210 34,443

16,812

59,395

172.083

13%

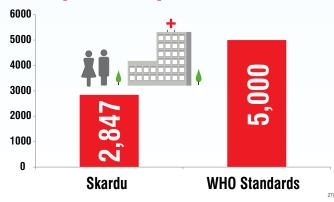
87%

**Number of Nurses** 

22



## **Population per Health Facility**



1000 - 800 - 600 -

## **Population per Bed**

